

DATE: January 19, 2024 News Release: 24-01

Commander Intersects 140 m of 0.1% CuEq in drilling at Burn Porphyry Copper Property, British Columbia

Figure 2: Drill Hole Plan plotted on First Vertical Derivatibe of Airborne Magnetics

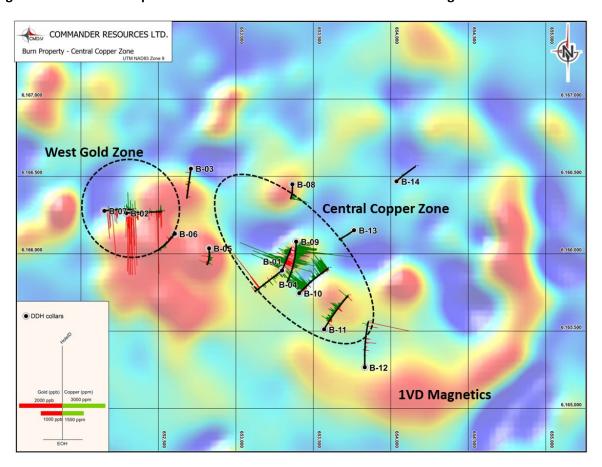




Figure 3: Drill Hole Plan: West Gold Zone Detail

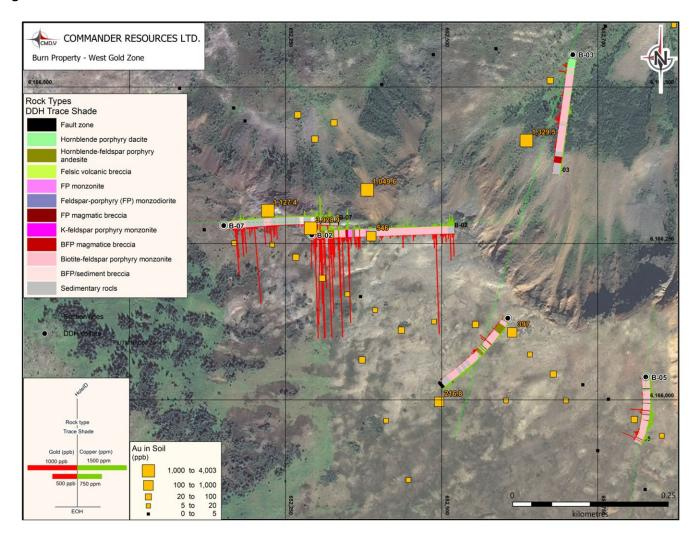




Figure 4: Drill Hole Plan Central Copper Zone

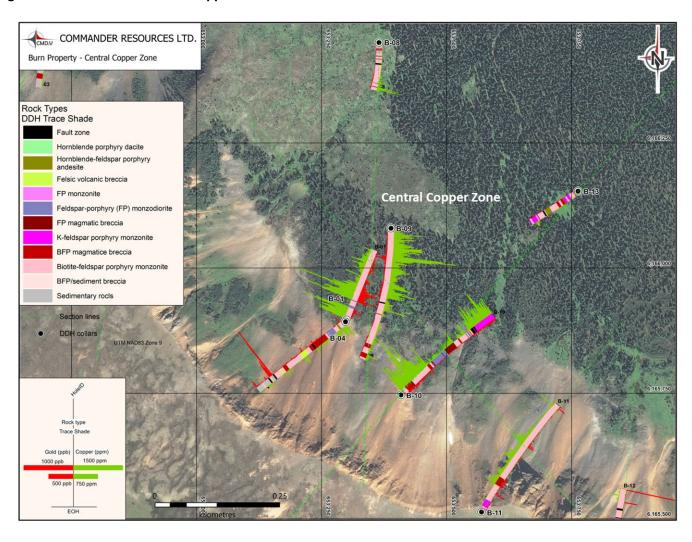




Figure 5: Section B-07, B-02

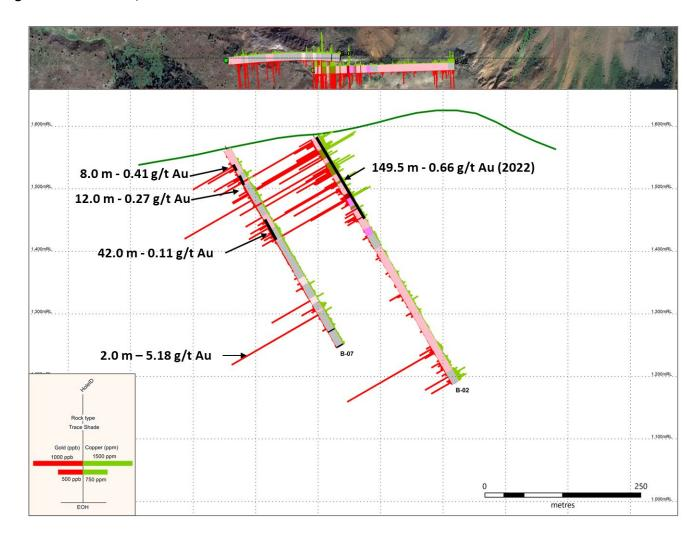




Figure 6: Section B-01, B-08, B-09

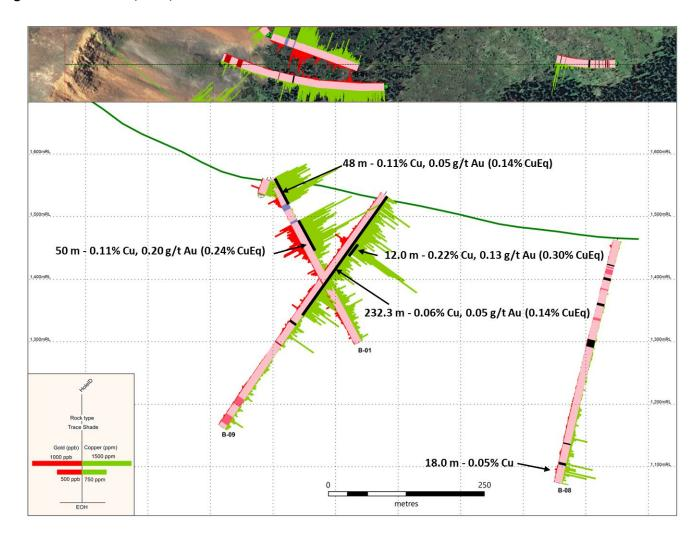




Figure 7: Section B-10, B-13

